


# Stafford Township Forecastle Basin / Lake – Accessibility & Passive Park









Proposal by the Township of Stafford



#### Agenda





#### Accessibility

The quality of being easily reached, entered, or used by people



One in which good health and well-being flourish across geographic, demographic, and social sectors; fostering healthy equitable communities guides public and private decision making; and everyone has the opportunity to make choices that lead to healthy lifestyles.



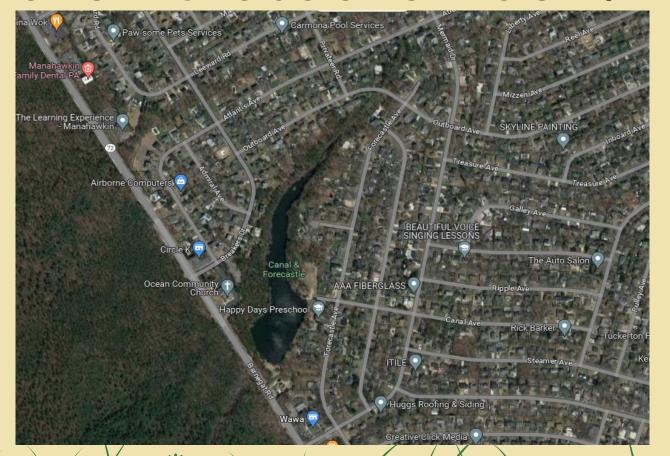
#### **Scenic**

Providing or relating to views of impressive or beautiful natural scenery





#### Where is Forecastle Basin/Park?





## What does the pathway look like now? – Canal & Forecastle









### What does the pathway look like now? – Canal &



#### Forecastle





# What does the pathway look like now? – Canal & Forecastle








## What does the pathway look like now? – Canal & Forecastle







# What does the pathway look like now? – Breakers & Forecastle







## What does the pathway look like now? – Breakers & Forecastle







What does the pathway look like now? – Breakers & Forecastle











## What does the pathway look like now? – Rt 72 & Forecastle









# What does the pathway look like now? – Rt 72 & Forecastle









# What does the pathway look like now? – Rt 72 & Forecastle









### Why create a passive park in Stafford Township?

- 1. Create an all inclusive passive recreation park for the community;
- 2. Promoting Community Wellness;
- 3. Providing Connection Space;
- 4. Encouraging Activity in ALL Kids & Adults;
- 5. Conserving Wild Areas to show scenic views to the community;
- 6. Creating Safe Gathering Places;
- 7. Including Everyone in Play;
- 8. Safety; and
- 9, Improved Property Values.





### What is Stafford Township proposing to do?

- Improve approximately 2,600 LF of the existing trails around Forecastle Basin/Lake to provide a better experience for the residents and visitors to enjoy the scenic nature of this area as well as provide a location for easier access to fishing.
- Improve the trail to provide wheelchair accessibility by compacting the existing soil and installing a six (6) foot wide paved surface to allow for safe and traversable pathways.

#### Why a paved surface?

- 1.All inclusive passive park for the community to enjoy the area;
- 2.Allowing access to a passive area and to enjoy nature and the scenery around us.





Difference between stone and asphalt?

Type of Walking Surface	Stormwater Runoff (Per Foot Basis – 10 year Storm Event)
Compacted Stone Trail	1.31 Cubic Feet per foot of trail
Asphalt Trail	2.18 Cubic Feet per foot of trail

- The soils are a type A soil and are very permeable.
- Runoff will easily perc into the surrounding soils without impacting the lake.
- The proposed paved asphalt surface will be pitched so the runoff will discharge away from the lake.







#### What could it look like?







#### Why do this?




- Community
- Nature
- Safety







### Why do this?







### What is in place to do this project?

#### Funds:

- \$100,000 Capital Funds
- \$140,000 Available in Tree Funds
- Backing & Staff:
  - The Mayor, Township Council, Township staff and professionals committed to the project
  - The staff to maintain the passive park, including trash and recycling pickup
  - Proposed Reforestation 15,600 SF of path with a reforestation of the park with the 35,000 SF) of tree plantings



Examples of making the community more inclusive in the Township





- Manahawkin Lake Park
- Fully ADA
   Playground
- Poured in Place Rubber Surface
- Opened in 2022





## Examples of making the community more inclusive in the Township





- Stafford Park
- ADA Playground
- Poured in Place Rubber Surface
- Opening in 2023









### What do we need to make this happen?



